

# Belfountain & Brimstone Parking Review

# Preferred Alternative Recommendation



# **Belfountain & Brimstone Parking Review**

#### **Local Parking Issues**

- Shoulder parking is uncontrolled
- Drivers park in less desirable areas and instances of driveway blocking
- Unsafe for residents, pedestrians, road users and those who park

#### **Completed**

- As-built road survey to determine locations that are available for shoulder parking.
- Developed four (4) parking alternatives for consideration by the public.
- Safety prescreening of proposed shoulder parking spaces.
- Gathered public feedback, used to develop recommendations

# **Parking Alternatives**



# 2



# 4

#### **Do Nothing**

#### **Pros**:

- Parking will be available as it is today
- Presence of on-street parking results in reduced speeds

#### Cons:

- Drivers may park in inappropriate areas
- Pedestrians exposed to live traffic

#### **Parking Permitted**

#### Pros:

- Parking will be available in suitable locations
- Prohibited parking areas will be identified
- Proper sightlines at residents' driveways
- Presence of onstreet parking results in reduced speeds

#### Cons:

 Reduced parking opportunities in comparison to "Do Nothing" option

#### 1/2 Month Restriction

#### **Pros:**

- Parking will be available in suitable locations
- Prohibited parking areas will be identified
- Ensures proper sightlines at driveways
- Reduces pedestrian
   exposure to live traffic; the
   opposite shoulder can
   provide pedestrian space

#### Cons:

- Drivers will have to be aware of parking prohibition changes within the month
- Potential increase in parking violations

#### **Full Restriction**

#### **Pros**:

- Ensures proper sightlines for residents' driveways
- Prohibited parking areas will be identified
- Allows for the shoulders to be travelled on by pedestrians

#### Cons:

- No shoulder parking opportunities
- No shoulder parking –
   no reduction in speed
- Requires the most enforcement to ensure compliance

# **Safety Prescreening Criteria**

**Pedestrian Safety** 

Sightlines

**Driveway Spacing** 

**Existing Parking Prohibition** 

Minimum Stall Requirements

Pedestrian space of 1.5 m is available on shoulder where parking is permitted

6 m near intersection and 3 m each side of driveway is protected for visibility and turning radius

Parking is prohibited where closely spaced driveways are present

No change or extend

 $2.5 \text{ m} \times 6.5 \text{ m}$  minimum parking stall



# **Belfountain & Brimstone Parking Review**

# **Study Area**

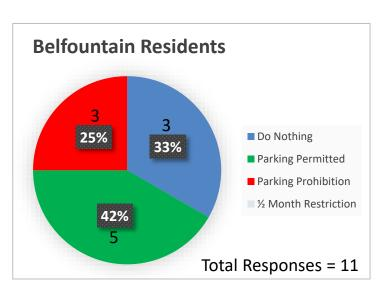






# Belfountain - Mississauga Road

# Bush Street to north of Caledon Mountain Drive





### Permit parking on both sides of road

## **Peel Resident Visitors** Do Nothing ■ Parking Permitted ■ Parking Prohibition 1/2 Month Restriction Total Responses = 59



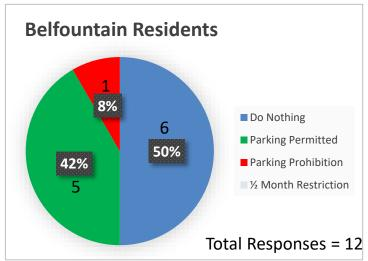
**Study Area: Parking Zone 1** 

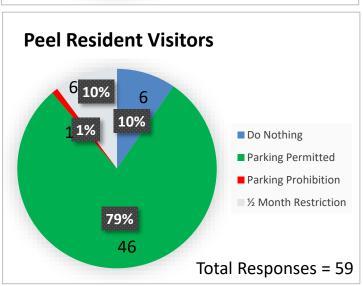
**Recommendation** 

# **Belfountain - Bush Street**

# Shaws Creek Road to Mississauga Road

 $\mathbf{\omega}$ 







#### **Recommendation**

Permit parking on both sides of road.



**Study Area: Parking Zone 2** 

# **Belfountain Core: Existing & Proposed Conditions**



#### Legend

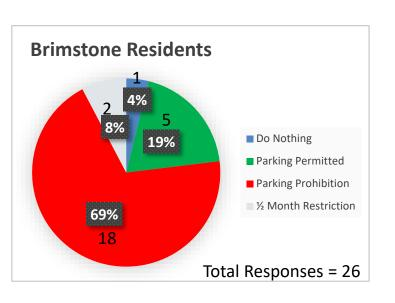
- Existing Parking Prohibition
- Existing Permitted public parking
- **Existing Private parking spaces**
- Existing Stopping prohibition zone

#### **Recommendation**

•••• New Parking Prohibitions

# **Brimstone - Forks of the Credit Road**

## Dominion Street to west of Pattulo Street



Do Nothing

■ Parking Permitted

■ Parking Prohibition

■ ½ Month Restriction

Total Responses = 62

**Peel Resident Visitors** 



# FORKS OF CREDIT ROAD FORKS OF CREDIT ROAD

#### **Recommendation**

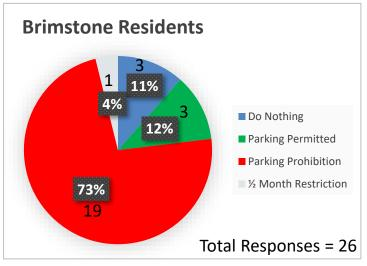
Permit parking on north side of road only.

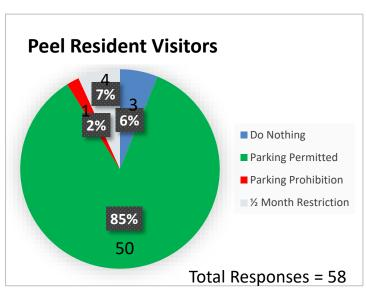
Prohibit parking near Dominion Street.

**Study Area: Parking Zone 4** 

# **Brimstone - Forks of the Credit Road**

### East of Pattulo Street to west of McLaren Road







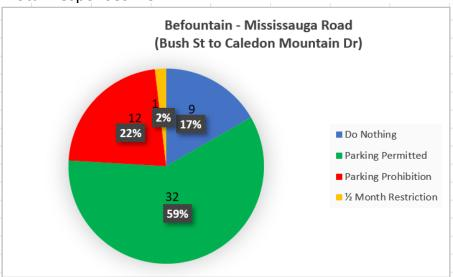
#### **Recommendation**

Permit parking on north side of road only.

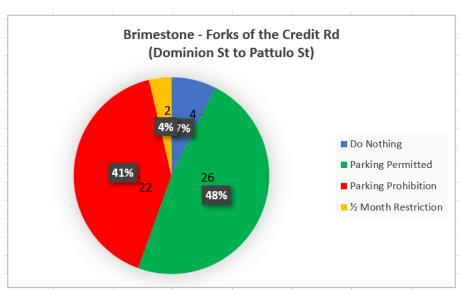
**Study Area: Parking Zone 5** 

## **Caledon\* Residents**

Total Responses = 54



Study Area Parking Zone 1



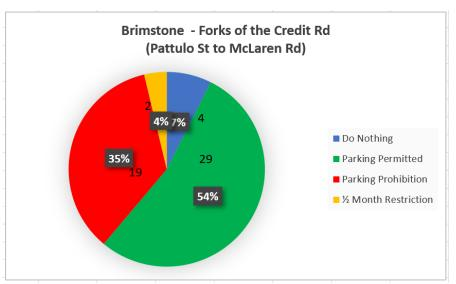
Belfountain - Bush Street
(Shaws Creek Rd to Mississauga Rd)

2
4%
9
17%
12

Do Nothing
Parking Permitted
Parking Prohibition
31
57%

Month Restriction

Study Area Parking Zone 2





# Belfountain & Brimstone Recommended Parking Alternative

#### **Parking Alternative 2**

- ✓ Allow shoulder parking in suitable safe locations, based on demand and prohibit parking where unsafe
- ✓ Less parking allocated overall but safer
- ✓ Protects pedestrian space on shoulder
- ✓ Shoulder parking effectively narrows the road creating a traffic calming effect
- ✓ Provides parking for residents, visitors, fishing clubs, trail maintenance service, cycling clubs and customers

Staff will continue to monitor activity on roads within the study area to assess the need for assisted pedestrian crossing.

# **Next Steps**

We are here (Q4) November 2023:

Region's findings of the Parking Review for Preferred Alternative Recommendation and Parking Allocation

Report to Regional Council to Amend the Region's Traffic By-law 15-2013, (Q1) 2024.

Brimstone parking zones will be implemented by Peel Road Maintenance, (Q2) 2024.

Belfountain Parking zones to be incorporated into Capital Project (Q2) 2024.



# **Thank You**

Should you have any questions, please contact:

Damian Jamroz
Supervisor, Traffic Engineering
Transportation Operations
Public Works

905-791-7800 extension 7856 damian.jamroz@peelregion.ca

Nathan Sinka Technical Analyst, Traffic Engineering Transportation Operations Public Works

905-791-7800 extension 7863 nathan.sinka@peelregion.ca