NOTICE OF FIRST PUBLIC INFORMATION CENTRE

MUNICIPAL CLASS ENVIRONMENTAL ASSESSMENT

REGIONAL ROAD 107 (BOVAIRD DRIVE) FROM LAKE LOUISE DRIVE/WORTHINGTON **AVENUE TO 1.45 KM WEST OF HERITAGE ROAD**

The Study

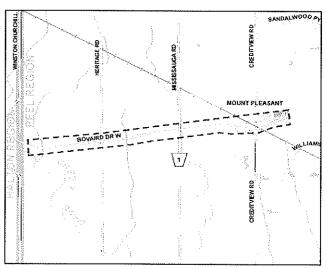
The Regional Municipality of Peel is completing a Municipal Class Environmental Assessment for improvements to Bovaird Drive from Lake Louise Drive/Worthington Avenue to 1.45 km west of Heritage Road. The approximate limits of the project area are illustrated on the map.

The study will examine the need and feasibility of various improvement options to address traffic capacity issues, deficiencies in storm drainage, facilities for pedestrian and cyclist movements and transit system expansion along Bovaird Drive.

The Process

The study is being conducted in compliance with Schedule C of the Municipal Class Environmental Assessment (June 2007), which is approved under the Ontario Environmental Assessment Act. The Class EA process will include public review and agency consultation, an evaluation of road improvement alternatives, an

assessment of the potential environmental effects of the proposed improvements, and identification of reasonable measures to mitigate any adverse impacts.



Public Information Centre

Two Public Information Centres (PICs) are planned for this study. The first PIC will consist of an informal drop-in centre with display boards to present the study background information including problem statement, an evaluation of alternative planning solutions and next steps. Representatives from the Region and AMEC Earth and Environmental will be present to answer questions and discuss the next steps in the study. The first PIC is scheduled for:

Date: Tuesday May 18th, 2010

Time: 6:00 p.m. to 8:00 p.m.

Location: The Peel Regional Police Association

> 10675 Mississauga Road Brampton, ON L7A 0B6

The second PIC is tentatively planned for Fall 2010. Notification of that PIC will be provided by means of a similar newspaper advertisement and with invitation letters sent to those on the project mailing list.

Comments

Public consultation is vital to this study. We want to ensure that anyone who has an interest in the proposed project has the opportunity to get involved and provide input. If you cannot attend the PIC, there are other ways you can provide input and/or be kept informed:

- Visit the Region's website for study updates.
- Contact one of the following team members if you have any questions, comments, or wish to be added to the mailing list.

Mr. Neal Smith, C.E.T. **Project Manager, Transportation** Region of Peel - Public Works Department 9445 Airport Road, 3rd Floor

Brampton ON L6S 4J3

Phone: 905-791-7800 ext 7866/ Toll free: 1-888-919-7800

Fax: 905-791-1442

Email: neal.smith@peelregion.ca

Mr. David Sinke, P.Eng Consultant Project Manager **AMEC Earth and Environmental**

3215 North Service Road, Box 220 Burlington, ON L7R 3Y2

Phone: 905-335-2353/Toll Free: 1-866-751-2353

Fax: 905-335-1414

Email: david.sinke@amec.com

Information will be collected in accordance with the Municipal Freedom of Information and Protection of Privacy Act. With the exception of personal information, all comments will become part of the public record.



Mr. Dave Bell Senior Program Officer Canadian Environmental Assessment Agency - Ontario Region 55 St. Clair Avenue East, Suite 907 Toronto, ON M4T 1M2

Mr. Marc-Andre Millaire Litigation Team Leader Indian and Northern Affairs 10 Wellington Street Gatineau, QC K1A 0H4

Mr. Gregg Dahl Senior Policy Analysist Office of the Federal Interlocutor for Metis and non-status Indians 66 Slater Street, Room 1218 Ottawa, ON K1A 0H4

Environmental Unit Re. Environmental Assessment Coordiantion Indian and Northern Affairs 25 St.Clair Avenue East, 8th Floor Toronto, ON M4T 1M2

Ms. Cindy Latendresse Admin. Asst / Co-ordinator Fisheries and Oceans Canada 3027 Harvester Road, Unit 304 Burlington ON L7R 4K3

Chiefs of Ontario Office 111 Peter Street Suite 806 Toronto ON M5V 2H1

Mr. Richard Saunders
Director - Negotiations, Negotiations Branch
Ontario Secretariat for Aboriginal Affairs
720 Bay Street, 4th Floor
Toronto ON
M5G 2K1

Ms. Nicole Cheechoo Policy Analysis Treaties and Aboriginal Government Indian and Northern Affairs 10 Wellington Street, 8th Floor Gatineau, QC K1A 0H4

Mr. Don Boswell Senior Claims Analyst Specific Claims Branch Ontario Research Team Indian and Northern Affairs Canada 10 Wellington Street, Room 1310 Gatineau, QC K1A 0H4

Mr. Glenn Gilbert Environmental Unit, Lands and Trusts Services Indian and Northern Affairs Canada 25 St.Clair Avenue East, 8th Floor Toronto, ON M4T 1M2

Mr. Allan Dokis Intergovernmental Affairs Director Anishinabek Nation/Union of Ontario Indians, Nipissing First Nation P.O. Box 711 North Bay ON P1B 8J8

Ms. Rolanda Elijah Director of Intergovernmental Affairs Association of Iroquois and Allied Indians 387 Princess Avenue London ON N6B 2A7 Chippewas of Georgina Island RR2, PO Box 13 Sutton West OM L0E 1R0

Chief William Montour Six Nations Council - Land and Resources 2498 Chiefswood Road, P.O. Box 5000 Ohsweken ON N0A 1M0

Chief Greg Cowie Hiawatha First Nation 123 Paudash Street, R.R. #6 Keene ON K0L 2G0

Chief Keith Knott Curve Lake First Nation 22 Winookeeda Road Curve Lake ON K0L 1R0 Mississaugas of the New Credit First Nation 2789 Mississauga Road, R.R. 6 Hagersville ON N0A 1M0

Chief Tracy Gauthier
Mississaugas of the Scugog Island
22521 Island Road
Port Perry ON L9L 1B6

Chief James R. Marsden Alderville First Nation PO Box 46, R.R. #4 Roseneath ON K0K 2X0

Chief Brian Laferme

Grand Chief Konrad Sioui Conseil de la Nation Huronne-Wendat 255, rue Chef-Michel Laveau Wendake, QC G0A 4V0

Mr. Liam Marray Senior Planner / Ecologist Credit Valley Conservation Authority 1225 Old Derry Road Mississuaga ON L5N 6R4

Ms. Shannon McNeil Environmental Resource Planner and EA Coordinator Ministry of the Environment 5775 Yonge Street, 8th Floor North York ON M2M 4J1

Mr. J. Budz
District Manager
Ministry of the Environment
Halton-Peel District Office
4145 North Service Road, Suite 300
Burlington ON L7L 6A3

Ms. Tracy Goodwin
District Manager
Ministry of the Environment
Halton-Peel District Office
4145 North Service Road, Suite 300
Burlington ON L7L 6A3

Mr. Tracy Smith
District Manager
Ministry of Natural Resources
Aurora District
50 Bloomington Road West
Aurora ON L4G 3G8

Ms. Carol Newmann Rural Planner Ministry of Argicultural, Food and Rural Affairs Agricultural Land Use RR1 Fergus, ON N1M 2W5

Mr. Anil Wijesoorya General Manager, Planning Services Ontario Realty Corporation 1 Dundas Street West, Suite 2000 Toronto ON M5G 2L5

Ms. Sheryl Bennett Senior Officer Accomodation Services Section Ontario Provincial Police 777 Memorial Avenue, 1st Floor Orillia ON L3V 7V3

Mr. W.M.C. Wilson Environmental Planner Government of Ontario, Management Board Secretariat Land Development Branch 16th Floor, 777 Bay Street Toronto ON M5G 2E5

Mr. Ted Lagakos
Corridor Management Technician
Ministry of Transportation
1201 Wilson Avenue
7th Floor, Atrium Tower
Downsview ON M3M 1J8

Mr. Alan Kary Deputy Director Ministry of Aboriginal Affairs, Policy and Relationships Branch 720 Bay Street, 4th Floor Toronto ON M5G 2K1 Mr. Winston Wong Heritage Planner Ministry of Culture Culture Services Unit 400 University Avenue, 4th Floor Toronto ON M7A 2R9

Mr. Julius Lindsay Reporting Specialist Ontario Realty Corporation 1 Dundas Street West, Suite 2000 Toronto ON M5G 2L5

Mr. Michael Johnson Manager Culture, Sport Recreation Ministry of Culture 400 University Avenue, 4th Floor Toronto ON M7A 2R9

Mr. Tim Haldenby Senior Planner Provincial Planning and Environmental Services Branch Ministry of Municipal Affairs and Housing 777 Bay Street, 14 Floor Toronto ON M5G 2E5

Mr. Lou Politano Manager Ministry of Transportation, Engineering Office 1201 Wilson Avenue, 4th Floor, Atrium Tower Downsview ON M3M 1J8

Ms. Dorothy Moxzynski
EA Co-ordinator
Ministry of the Enviornment,
Central Regional Office
2775 Yonge Street, 6th floor,
Place Nouveau Bidg.
North York, ON M2M 1P5

Mr. Greg Ashlee Manager, Transportation Planning and Development GO Transit 20 Bay Street, Suite 600 Toronto, ON M5J 2W3

Ms. Rosmary Keenan Interim Chair Brampton Environmental Community Advisory Panel CAW Hall, 23 Regan Road Bramtpon ON L7A 1B2

Mr. R.E. LeMay Superintendent of Business Affairs Dufferin-Peel Catholic District School Board 40 Matheson Boulevard West Mississauga ON L5R 1C5

Ms. Lynn Chaput
Bell Canada
Municipal Operations Centre
100 Borough Drive, Floor 5 Blue
Scarborough ON M1P 4W2

Ms. Janice Young Manager - Right of Way Bell Canada F3 Section Green 100 Borough Drive Scarborough ON M1P 4W2

Mr. Anthony Segreto
Telus Communcations
11 King Street West, 11th Floor
Toronto ON M5H 4C7

Mr. Paul Mountford Intermediate Planning Officer Peel District School Board H.J.A. Brown Education Centre 5650 Hurontario Street Mississauga ON L5R 1C6

Mr. J.P. Melito Superintendent of Planning and Operations Dufferin-Peel Catholic District School Board 40 Matheson Boulevard West Mississauga ON L5R 1C5

Ms. Carol Goossens Bell Canada 20 Hunter Street West, 6th Floor Hamilton ON L8N 3H2

Mr. Greg Johnson AT & T Canada 50 Galaxy Boulevard Etobicoke ON M9W 5X2

Mr. Camelo Tancioco Manager of Special Projects Enbridge Gas Distribution Inc. P.O. Box 650, STN A Scarborough ON M1K 5E3 Mr. Kerry Dick Enbridge Gas Distribution Inc. Construction and Maintenance Department 6 Colony Court Brampton ON L6T 4E4

Ms. Angatha Le Donne Planning Co-ordinator Rogers Cable TV Limited 3573 Wolfedale Road Mississauga ON L5C 3T6

Mr. Walter Watt
Coordinator Crossings and Pipelines
Trans-Northern Pipelines
45 Vogell Road Suite 310
Richmond Hill ON L4B 3P6

Mr. Alfred Roth C.E.T. Union Gas 360 Strathearne Avenue North Toronto ON L8H 5L1

Ms. Marion Wright
OPE Coordinator - GTA West
Rogers Cable TV Limited
3573 Wolfedale Road
Mississauga ON L5C 3T6

Mr. Russ McLean Manager of Distribution Planning Enbridge Gas Distribution Inc. 500 Consumers Road North York ON M2J 1P8

Mr. Vito Cassano System Planner Rogers Cable TV Limited 3573 Wolfedale Road Mississauga ON L5C 3T6

Ms. Katherine Lange Trans Canada Pipelines 11200 Weston Road P.O. Box 790 Maple ON L6A 1S7

Mr. Brian McCormick Manager, Environmental Services and Approvals Hydro One Networks Inc. 483 Bay Street, 14th Floor Toronto ON M5G 2P5

Ms. Susan Fennell
Mayor
City of Brampton
2 Wellington Street West
Brampton ON L6Y 4R2

Mr. Paul Palleschi Regional Councillor - Ward 6 City of Brampton 2 Wellington Street West Brampton ON L6Y 4R4 Mr. John Hutton
City Councillor - Ward 6
City of Brampton
2 Wellington Street West
Brampton ON L6Y 4R6

Mr. Gene Carazzola Project Leader - AcceleRide Brampton Transit 8850 McLaughlin Road, Unit 2 Brampton ON L6Y 5T1

Ms. Rosmary Keenan Interim Chair Brampton Environmental Community Advisory Panel CAW Hall, 23 Regan Road Bramtpon ON L7A 1B2

Mr. Chris Duyvestyn Manager, Infrastructure Planning, Works and Tranportation City of Brampton 8850 McLaughlin Road Brampton ON L6Y 5T1

Mr. Lincoln Kahn Manager, Environmental Services City of Mississauga City Centre Mississauga ON

Chief H. M. Metcalf Peel Region Police Attention: Sergeant Dale Waller 7750 Hurontario Street Brampton ON L6V 3W6

Mr. Peter F. Dundas Director, Ambulance and Emergency Programs Peel Regional Paramedic Services (EMS) 5299 Maingate Drive Mississauga ON L4W 1G8 Ms. Lisa Clark
Planning Co-ordinator
Brampton Transit
185 Clark Boulevard
Brampton ON L6T 3J1

Mr. Jim Leonard Heritage Co-ordinator COB, for Brampton Heritage Board 2 Wellington Street West Brampton ON L6Y 4R6

Chief Andrew MacDonald Chief, Brampton Fire Brampton Fire and Emergency Services 8 Rutherford Road South Brampton ONL6W 3J1

Mr. Mike Grodzinski Operation Planning and Resources Peel Region Police Department 7750 Hurontario Street Brampton ON L6V 3W6



May 5, 2010 Project: 109089-12

«Title» «First_Name» «Last_Name» «Position__» «Agency» «Address» «CityProvPC»

Dear Sir/Madam:

RE: Notice of Public Information Centre No.1

Bovaird Drive Class Environmental Assessment:

From Lake Louise Drive/Worthington Avenue to 1.45 km west of Heritage Road

The Region of Peel is progressing with a Class Environmental Assessment (EA) Study for transportation corridor improvements on Bovaird Drive (Regional Road 107) from Lake Louise Drive/Worthington Avenue to 1.45 km west of Heritage Road in the City of Brampton. The study is being carried out in compliance with Schedule 'C' of the Municipal Engineers Association *Municipal Class Environmental Assessment* (October 2000, as amended 2007).

A key component of the study is consultation with interested stakeholders (the general public, landowners and regulatory agencies). Two (2) Public Information Centres (PICs) are planned to provide interested parties with an opportunity to review and discuss issues related to the project. The first PIC is scheduled as follows:

Date:

Tuesday, May 18th, 2010

Time:

6:00 p.m. to 8:00 p.m.

Location:

The Peel Regional Police Association

10675 Mississauga Road Brampton, ON L7A 0B6

A copy of the "Notice of First Public Information Centre" is enclosed for your reference and to provide you with additional details. Following the PIC, the study findings will be reviewed in light of comments received and the preferred alternative will be confirmed.

We look forward to your assistance in the identification of pertinent issues affecting this project and thank you for your attention to this matter. If you are unable to attend but would like to provide comments, please forward them by June 2, 2010 to the undersigned at the Regional Municipality of Peel.

Yours truly,

Neal Smith, C.E.T.

Project Manager, Transportation Program Planning

Public Works Department Regional Municipality of Peel

Phone No.: 905-791-7800 ext. 7866

Fax No.: 905-791-1442

Email: neal.smith@peelregion.ca

c.c. David Sinke - AMEC Earth and Environmental

Encl.: Notice of First Public Information Centre
P:\Work\109089\corn\Letters\Agency\PICNo.1\PICNo.1\PICNo.1\(Agency\).doc



May 5, 2010 Project: 109089-12

«FIRST_NAME»
«MAILING1»
«CITY_PROV_» «POSTAL_COD»

Dear Sir/Madam:

RE: Notice of Public Information Centre No. 1

Bovaird Drive Class Environmental Assessment:

From Lake Louise Drive/Worthington Avenue to 1.45 km west of Heritage Road

The Region of Peel is progressing with a Class Environmental Assessment (EA) Study for transportation corridor improvements on Bovaird Drive (Regional Road 107) from Lake Louise Drive/Worthington Avenue to 1.45 km west of Heritage Road in the City of Brampton. The study is being carried out in compliance with Schedule 'C' of the Municipal Engineers Association *Municipal Class Environmental Assessment* (October 2000, as amended 2007).

A key component of the study is consultation with interested stakeholders (the general public, landowners and regulatory agencies). Two (2) Public Information Centres (PICs) are planned to provide interested parties with an opportunity to review and discuss issues related to the project. The first PIC is scheduled as follows:

Date: Tuesday, May 18th, 2010

Time: 6:00 p.m. to 8:00 p.m.

Location: The Peel Regional Police Association

10675 Mississauga Road Brampton, ON L7A 0B6

A copy of the "Notice of First Public Information Centre" is enclosed for your reference and to provide you with additional details. Following the PIC, the study findings will be reviewed in light of comments received and the preferred alternative will be confirmed.

We look forward to your assistance in the identification of pertinent issues affecting this project and thank you for your attention to this matter.

Sincerely,

Neal Smith, C.E.T.

Project Manager, Transportation Program Planning

Public Works Department
Regional Municipality of Peel

Phone No.: 905-791-7800 ext. 7866

Fax No.: 905-791-1442

Email: neal.smith@peelregion.ca

c.c. David Sinke - AMEC Earth and Environmental

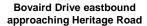
Encl.: Notice of First Public Information Centre P:\Work\10908\cor\Letters\Stakeholder\PiCNo.1\PiCNo.1\Stakeholder\.doc


Public Information Centre No. 1

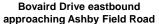
Bovaird Drive (Regional Road 107) From Lake Louise Drive/Worthington Avenue to 1.45 km west of Heritage Road Class Environmental Assessment

Tuesday, May 18, 2010











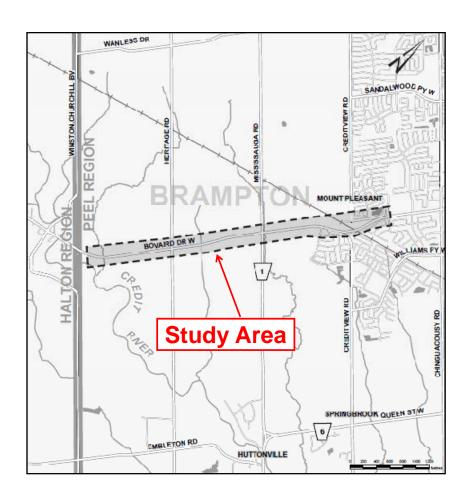


1. Welcome to Public Information Centre No.1

- Please sign in on the sheet provided.
- If you have any questions, our representatives will be pleased to discuss the project with you.
- Comment sheets are provided.
- Please place your completed comment sheets in the Comment Box or send to Neal Smith or David Sinke by June 2, 2010.



2. Study Area



The Study Area extends from Lake Louise Drive/Worthington Avenue to 1.45 km west of Heritage Road.



3. Purpose and Objectives of the Study

Purpose: To address existing and future deficiencies of Bovaird Drive, from Lake Louise Drive/Worthington Avenue to 1.45 km west of Heritage Road.

Objectives:

- Generate and evaluate options for resolution of deficiencies identified;
- Consult with a wide range of stakeholders to identify and resolve or mitigate issues of concern, and
- Meet requirements of the Municipal Class
 Environmental Assessment Process to permit the Region of Peel to proceed to detail design, and ultimately, construction.

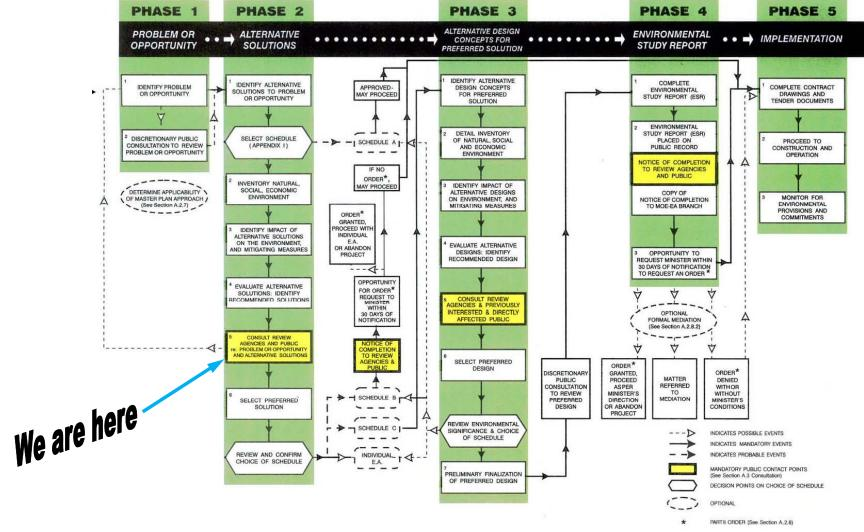


4. Municipal Class EA Process

- The Municipal Class Environmental Assessment (Class EA) process categorizes proposed municipal projects according to their anticipated environmental impact, and requires increasingly stringent review requirements as the magnitude of the anticipated environmental impact increases.
- This project will be conducted in compliance with Schedule "C" of the Municipal Engineers Association "Municipal Class Environmental Assessment," (October 2000, as amended 2007).

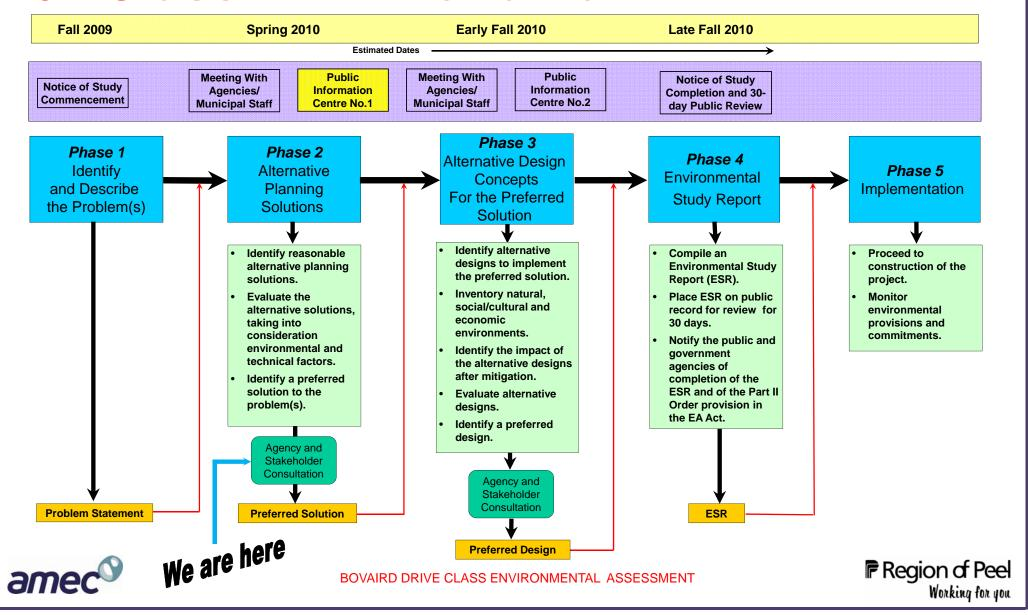


5. Municipal Class EA Process



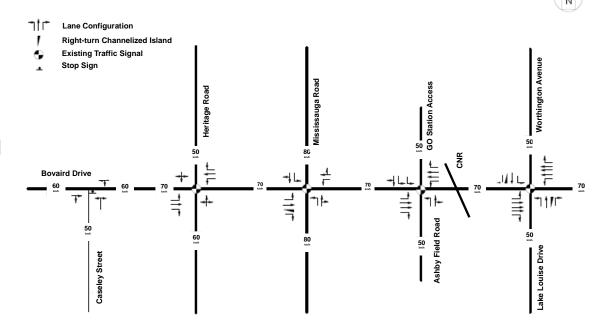


6. Class EA Timeframe



7. Existing Conditions – Transportation

- Urban cross section (three lanes eastbound and two lanes westbound) from Lake Louise Drive to Ashby Field Road, including the CNR overpass.
- Rural cross section (two lanes eastbound and one lane westbound) from Ashby Field Road to Mississauga Road. Widening of Bovaird Drive to four lanes up to Mississauga Road is currently under detail design phase and construction is planned to be completed by 2013.
- Rural two lane cross section from Mississauga Road to west study limit.
- Posted speed limit is 70 km/h from the east project limits to 730m west of Heritage Road, and 60 km/h from this point to the west project limits.
- Functionally classified as a major arterial roadway, under the jurisdiction of the Region of Peel.





8. Existing Conditions – Land Use

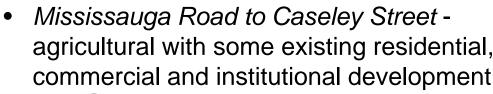
- Lake Louise Drive to Ashby Field Road a mix of residential and commercial land use, as well as a GO Station.
- Ashby Field Road to Mississauga Road mainly rural with some proposed urban development and existing commercial development at Mississauga Road. The Mount Pleasant Village neighbourhood is being designed adjacent to the Mount Pleasant GO Station. The Northwest Brampton Secondary Plan, for development of the remaining lands north of Bovaird Drive and south of Mayfield Road, is being finalized, along with supporting drainage and environmental studies.
- agricultural with some existing residential, commercial and institutional development.

South side of **Boyaird Drive west** of Heritage Road



Southwest corner of Bovaird **Drive and Mississauga Road**

Northwest corner of Bovaird Drive and Mississauga Road





9. Traffic Study Overview – Existing

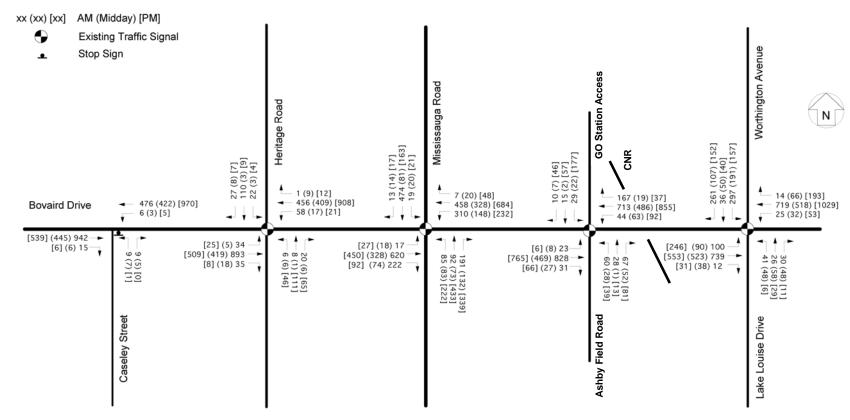


Exhibit 5
Existing Traffic Volumes, Roadway Peak Hours
Bovaird Drive Class EA



Schematic

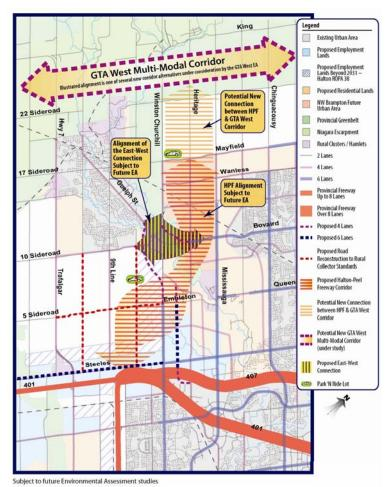
29-55fig10-01-18Figures

Form revision: 09/04/01



10. Halton Peel Boundary Area Transportation Study Recommendations

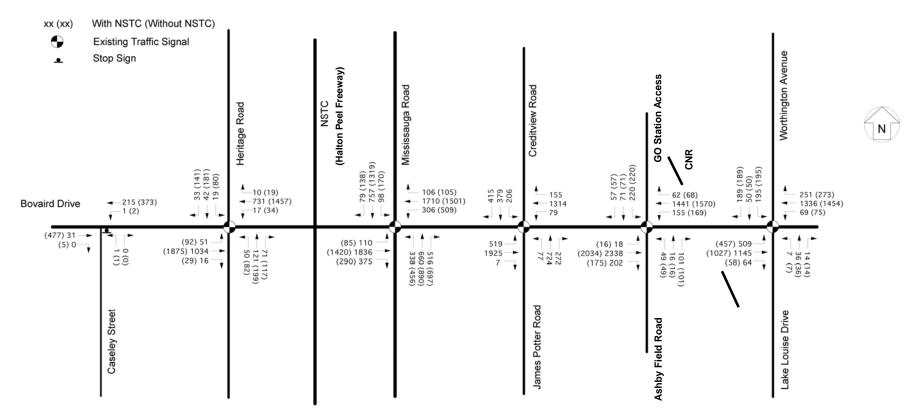
- The Halton-Peel Boundary Study (HP BATS)
 recommends that the Halton Peel Freeway be
 constructed, from the 407 ETR to the GTA West
 Corridor, crossing Bovaird Drive.
- Widening of Bovaird Drive from 2 to 6 lanes up to the Halton-Peel Freeway and from 2 to 4 lanes to access the Northwest Brampton Secondary Plan Area (to be determined through future studies). For the purpose of this study, Heritage Road is considered the limit of the four lane widening.
- East-West Connection from Bovaird Drive west of Halton-Peel Freeway to Georgetown (Corridor to be determined by a future EA). For the purpose of this study, Bovaird Drive west of Heritage Road will remain at two lanes until further studies are completed.







11. Traffic Study Overview – Year 2031



Note: Assessment of Bovaird Drive was completed with and without the Halton-Peel Freeway

Schematic

Exhibit 21 2031 Projected Traffic Volumes, PM Peak Hour Bovaird Drive Class EA



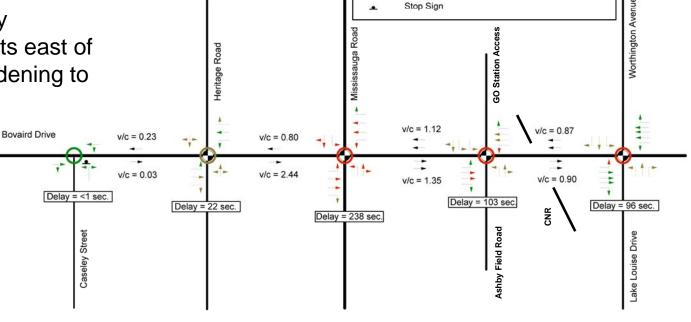
29-55fig10-01-18Figures

Form revision: 09/04/01



12. Level of Service for Do Nothing

The "Do Nothing" scenario maintains Bovaird Drive in its present configuration west of Mississauga Road and proceeds with currently approved improvements east of Mississauga Road (widening to four lanes).



Notes: Analysis assumes capacity per lane of 950 vehicles per hour at Bovaird Drive.

Delay = Overall intersection delay in seconds

v/c = Midblock volume to capacity ratio

Level of Service - Overall Intersection

Green = Good (LOS A to B)

Existing Traffic Signal

Level of Service - Individual Intersection Movement

Gold = Fair to Acceptable (LOS C to D)

Red = Poor to Unacceptable (LOS E to F)

Schematic

Exhibit 1

2031 Traffic Volumes, Weekday PM Peak Hour, Do Nothing Scenario, With North-South Transportation Corridor Boyaird Drive Class EA



29-55fig10-01-18Figures



13. Problem Statement

Based on a review of existing and future conditions, as well as preliminary consultation with stakeholders, the following problem statement has been developed:

Improvements are needed along the Bovaird Drive corridor in order to:

- Accommodate existing and future traffic demands;
- Accommodate future transportation network improvements (Halton-Peel Freeway);
- Accommodate transit system expansion along the corridor;
- Address drainage deficiencies and opportunities for Stormwater Management, and
- Accommodate pedestrian and cyclist movements through the corridor.



14. Environmental Inventories

The following environmental inventories are being completed for the

Bovaird Drive project:

- Terrestrial Resources;
- Drainage and Storm water Management;
- Groundwater Resources;
- Fisheries and Fish Habitat Assessment;
- Traffic Noise;
- Archaeological Assessment, and
- Built Heritage and Cultural Landscape.

Results of the Environmental Inventories are shown on the adjacent drawings.



Huttonville Creek east of Mississauga Road



Bovaird Drive west of Heritage Road



15. Alternative Solutions

- 1: **Do Nothing:** Maintain Bovaird Drive in its present configuration west of Mississauga Road. Proceed with currently approved improvements only, east of Mississauga Road.
- 2: Improve other Roads: Improve adjacent parallel arterial roadways to accommodate the projected future traffic demand for Bovaird Drive.
- **3: Transit Service Improvements**: Improve existing public transit service within the City of Brampton, and connect to the major activity areas of the Greater Toronto Area (GTA), to encourage a shift in modal choice for automobile to public transit modes.
- 4: Travel Demand Management (TDM): TDM measures are aimed at shifting travel behaviour to reduce peak hour vehicular traffic demand. Such measures may include increasing the number of car-pool parking facilities, creating high occupancy vehicle (HOV) lanes, introduction of flexible work hours by major employers and facilitating active modes of transportation such as walking and cycling.
- 5: Widen Bovaird Drive with Intersection Improvements: Addition of through traffic lanes (6 lanes from Lake Louise Dr. to the Halton-Peel Freeway and 4 lanes from the Halton Peel Freeway to the access to the Northwest Brampton Secondary Plan Area) including intersection improvements to increase traffic capacity of the corridor.
- **6: Combination:** Combine alternatives 3-5 as mentioned above to increase the overall effectiveness of individual alternatives and reduce environmental impacts.



16. Evaluation Criteria and Description

Component	Evaluation Criteria	Description			
	Wetlands and Vegetation	oximity, size, characteristics and sensitivity of significant natural areas, terrestrial ecosystems and wetlands. Potential impa ss of natural areas, terrestrial ecosystems or wetland area, function or habitat.			
Natural	Wildlife Habitat	Presence of identified or documented wildlife habitat areas. Potential adverse effects on existing wildlife due to disturbance or loss of habitat.			
Environment	Groundwater/ Surface Water/ Drainage	Potential adverse effect to groundwater resources and private water wells. Potential adverse affect on surface water quality, erosion or flood potential.			
	Fisheries and Water Quality	Potential impacts to fish community and habitat as a result of the proposed alternatives and potential impacts to water quality as result of the proposed alternatives. Potential adverse effect on surface water quality, erosion and flood potential.			
	Land Use	Presence, number and characteristics of residences, community facilities, public parks, institutions or businesses within or adjacent to the study corridor.			
	Noise	Number and characteristics of noise sensitive receivers (generally residences adjacent to the study corridor). Potential effective related noise on residences, adjacent to the study corridor.			
Social, Cultural &	Archaeology and Cultural Heritage Resources	Presence and characteristics of registered archaeological resources and designated built heritage resources under the Heritage Act. Potential adverse impacts on archaeological resources and built heritage resources within or adjacent to the study corridor.			
Economical Environnent	Agricultural	Presence and characteristics (agricultural capability of soil) of agricultural lands within the study corridor. Potential adverse impact of loss of agricultural lands within the study corridor.			
	Access Considerations	Potential adverse effects include limited access during construction and changes to residential or commercial entrances.			
	Utilities	Potential adverse effects on existing utilities. Opportunity to accommodate future utilities.			
	Construction Disruptions	Potential adverse effects include noise, dust and disruption to existing traffic.			
	Safety	Safety related factors include roadway geometrics, roadside hazards, intersection design, and signalization.			
Transmortation	Travel Delay/ Traffic Capacity	Potential to address existing and future capacity and operational needs. Potential for adverse effects including traffic delays during construction.			
Transportation	Transit	Potential to address transit needs for future planned transit initiatives.			
	Active Modes of Transportation	Potential to address requirements for active modes of transportation like walking and cycling			
Cost	Capital Cost	Capital costs of the proposed improvements.			
Transportation Plans and Policies	ns and and City Transportation Plans Brampton's Transportation and Transit Master Plan and the Halton Peel Boundary Area Transportation Study (HPBAT				



17. Evaluation of Alternative Solutions

1. Maintain Bovaird Drive to 2 lanes west of Mississauga Road and widen to 4 lanes east of Mississauga Road as approved 2. Improve adjacent Natural Environment Economical Environment Economical Environment Economical Environment If the projected increase in travel demand is not addressed it could lead to travel delay/increased for Mississauga Road as approved The effects on the Natural Environment and widen to 4 lanes east of Mississauga Road as approved Display the projected increase in travel demand is not addressed the travel demand for the 2031 planning horizon. As traffic demand and congestion increases overtime, traffic operations and traffic safety (potential for more accidents and injuries) will suffer. No potential to increase overtime, traffic operations and traffic safety (potential for more accidents and injuries) will suffer. No potential to increase overtime, traffic operations and traffic safety (potential for more accidents and injuries) will suffer. No potential to increase overtime, traffic operations and traffic safety (potential for more accidents and injuries) will suffer. No potential to increase overtime, traffic operations and traffic safety (potential for more accidents and injuries) will suffer. No potential to increase overtime, traffic operations and traffic safety (potential for more accidents and injuries) will suffer. No potential to increase overtime, traffic operations and traffic safety (potential for more accidents and injuries) will suffer. No potential to increase traffic operations and traffic safety (potential for more accidents and injuries) will suffer. No potential to increase traffic operations and traffic safety (potential for more accidents and injuries) will suffer. No potential to increase traffic operations and traffic safety (potential for more accidents and injuries) will suffer. No potential to increase traffic operations and traffic operations and traffic safety (potential for more accidents and injuries) will suffer. No potential to increase traffic o	Compatibility with Plans and Policies and Policies Not consistent with the transportation infrastructure needs established through the LRTP and HPBATS. s consistent with the transportation infrastructure eeds established through the LRTP and HPBATS ut does not meet all of the objectives of the plans.	Recommendation Not Recommended Recommended through
1. Maintain Bovaird Drive to 2 lanes west of Mississauga Road and widen to 4 lanes east of Mississauga Road as approved 2. Improve adjacent No adverse effects on the Natural Environment addressed it could lead to travel delay/sincreased travel times. Increased traffic congestion could result in driver frustration, and lost business opportunities due to delay and congestion increases overtime, traffic opperations and traffic safety (potential for more accidents and injuries) will suffer. No potential to incorporate transit services or pedestrian/cyclist facilities. Improve adjacent No adverse effects on the Natural Environment along the Royaird Drive corridor. However. In the effects on the social and cultural environment due to improvements on parallel roadways, are been assumed in the traffic modeling completed.	nfrastructure needs established through the LRTP and HPBATS. s consistent with the transportation infrastructure eeds established through the LRTP and HPBATS	Recommended through
Road as approved 2. Improve adjacent along the Boyaird Drive corridor. However, along the Boyaird Drive corridor and the Boyaird Drive corridor and the Boyaird Drive corridor. However, along the Boyaird Drive corridor and t	eeds established through the LRTP and HPBATS	
	eeds established through the LRTP and HPBATS	
features would not be realized. traffic using alternate routes. Opportunities to facilitate transit and active modes of transportation would not be realized. traffic using alternate routes. Opportunities to facilitate transit and active modes of transportation. This alternative will exist along Bovaird Drive. This alternative didness travel demand for the 2031 planning horizon. This alternative does not support transit or active modes of transportation.		other initiatives by the City and the Region but does not address issues directly for
		Bovaird Drive
5. Improve existing Environment. Adverse effects would be including potential property impacts for transit planning horizon on its own; only in conjunction with other improvements. Supports transit not	s consistent with the transit infrastructure needs stablished through the Brampton TTMP but does ot meet all the objectives of the LRTP, HPBATS nd TTMP.	Carried forward for further consideration
4. Interpolate Traver Environment (i.e. car pool lots and HOV lanes lifestyle habits and a shift in transportation modes. planning horizon on its own; only in conjunction which TDM is implemented (i.e. car pool lots and and	s consistent with the active transportation plans nd polices but does not meet all of the objectives f the LRTP, HPBATS and TTMP.	Carried forward for further consideration
Theasures		
Drive with consideration of design alternatives, and where adverse effects are unavoidable, mitigation would adverse effects are unavoidable, mitigation would adverse effects are unavoidable, mitigation would experiment of the extent possible, through consideration of design alternatives, and where adverse effects are unavoidable, mitigation would into the extent possible, through planning horizon through major capacity improvements. On its own this alternative does not support transit and active transportation identification.	s consistent with the transportation infrastructure eeds established through the LRTP and HPBATS of meets the major objectives of traffic capacity dentified by the plans. Does not address Transit nd Active Transportation needs.	Carried forward for further consideration
o. A combination of would be avoided to the extent possible, through would be avoided to the extent possible, through planning horizon through major capacity	s consistent with the transportation infrastructure eeds established through the Brampton TTMP, legion's LRTP and HPBATS.	Recommended





Positive



Neutral - Positive



Neutra



Negative - Neutra



legative



18. Preliminary Recommended Alternative Solution

The preliminary recommended alternative solution developed in consultation with agencies is Alternative 6: A combination of alternatives 3-5, as follows:

- 3. Transit service improvements
- 4. Travel Demand Management
- 5. Widen Bovaird Drive with intersection improvements to increase capacity

A combination of Alternative 3 - 5 will address the problem statement developed for the Bovaird Drive corridor, while minimizing environmental impacts.



19. Next Steps

- Receive public comments by June 2, 2010;
- Review and consider public and agency input;
- Finalize the preferred solution in light of comments received;
- Complete Environmental Inventory;
- Develop alternative design concepts;
- Complete detailed impact analysis;
- Complete evaluation of alternative design concepts;
- Develop proposals for mitigation of negative effects;
- Second meeting with agencies and stakeholders
- PIC No. 2 Fall 2010, and;
- Prepare and File Environmental Study Report.



20. How to Provide Your Comments



Complete a comment sheet

By Mail, Phone, Fax, Email to



Mr. Neal Smith, C.E.T.
Project Manager, Transportation
Region of Peel - Public Works Department
9445 Airport Road, 3rd Floor
Brampton ON L6S 4J3

Phone: 905-791-7800 ext 7866/

Toll free: 1-888-919-7800

Fax: 905-791-1442

Email: neal.smith@peelregion.ca

Mr. David Sinke, P.Eng

Consultant Project Manager

AMEC Earth and Environmental

3215 North Service Road, Box 220

Burlington, ON L7R 3Y2 Phone: 905-335-2353/ Toll Free: 1-866-751-2353

Fax: 905-335-1414

Email: david.sinke@amec.com



Please submit comments no later than June 2, 2010 (two weeks).

Thank you for your participation!





the conclusion of the study.

1. My property/interest is: (Please check all that apply)

[] back/front onto Bovaird Drive within

Bovaird Drive (Regional Road 107) from Lake Louise Drive/Worthington Avenue to 1.45 km west of Heritage Road Schedule 'C' Municipal Class Environmental Assessment



May 18, 2010

PUBLIC COMMENT SHEET - Public Information Centre No.1 - May 18, 2010

The Region of Peel has initiated a Class Environmental Assessment to consider a wide range of options for transportation corridor improvements to satisfy future travel demands on Bovaird Drive (Regional Road 107), from Lake Louise Drive/Worthington Avenue to 1.45 km west of Heritage Road. AMEC Earth & Environmental has been retained by the Region to complete the project. This questionnaire is your opportunity to comment on this study and indicate your concerns and preferences. Your views are important to us. Please take a moment to complete this questionnaire.

Please complete the form and deposit it in the "Comment Sheet" box. Please print. Thank you.

[] commercial/institutional property

		project limits		
	[]	back/front onto Bovaird Drive beyond project limit	[]	residential property
	[]	on an adjacent road	[]	agricultural property
	[]	general interest	[]	user of Bovaird Drive but not a local resident
2 .	we h shou	d on the presentation of the study issues ave identified, are there any other issued to be aware of? d on the evaluation of the alternative seagree with the preliminary recommended Widen Bovaird Drive to 6 lanes Transit Service improvements Travel Demand Management	es tha	The special of the state of the
	Yes [] No[]		EMBLETON RD HUTTONVILLE 200 000 000 000 000 000 000 000 000 00
Со	mment	ts:		
Th	a inform	nation on this comment sheet is collected in acco	rdana	a with the Environmental Assessment Act and will

become public information. All comments will be included in the Environmental Study Report and will be made public at

Personal information including addresses and telephone numbers will not be disclosed.



Bovaird Drive (Regional Road 107) from Lake Louise Drive/Worthington Avenue to 1.45 km west of Heritage Road Schedule 'C' Municipal Class Environmental Assessment



4. Please include your name and address. Name:	Postal Code:			
Address:	E-Mail:			
Please mail or fax your completed question	noire to:			
Please mail or fax your completed question Mr. Neal Smith, C.E.T.	Mr. David Sinke, P.Eng.			
Project Manager, Transportation	Consultant Project Manager			
Region of Peel - Public Works Department	AMEC Earth and Environmental			
9445 Airport Road, 3rd Floor	3215 North Service Road, Box 220			
Brampton ON L6S 4J3	Burlington, ON L7R 3Y2			
Phone: 905-791-7800 ext 7866/	Phone: 905-335-2353/			
Toll free: 1-888-919-7800	Toll Free: 1-866-751-2353			
Fax: 905-791-1442	Fax: 905-335-1414			
Email: neal.smith@peelregion.ca	Email: david.sinke@amec.com			
Tha	nk you for your time.			
Other Comments:	, , 			
				

The information on this comment sheet is collected in accordance with the Environmental Assessment Act and will become public information. All comments will be included in the Environmental Study Report and will be made public at the conclusion of the study.

Personal information including addresses and telephone numbers will not be disclosed.

May 18, 2010





Region of Peel

PUBLIC INFORMATION CENTRENo.1 - ATTENDANCE RECORD

Tuesday May 18, 2010

PLEASE PRINT

NAME	E-mail	ADDRESS (Please include Postal Code))
Dul di sil	Indian Har	11.18 ~ 10 1 6	2144
2		<u>/ (</u>	<i>7</i> 0
1		<u></u>	9,
1		_	
_			1624P
4		\underline{X}	CA2
		_	
		<u>_1</u>	74 OH2
		A	DE4,

	NAME	E-mail	ADDRESS (Please include Postal Code)
		124 - 1 1 1 1 1 1 1 1 1 1 1 1 1 1 1 1 1 1	
	-		
	<u> </u>		
	/ /		
V	/ . /		
1	VIEW	ippic ingersonais	DHZ
		3-	

NAME	E-mail	ADDRESS (Please include Postal Code)
1		<u>. 8</u>
JUPING FIRELTON		Jan 2
-		· ·



Summary of Public Information Centre

June 02, 2010 Our File: 109089-75

Subject: Class Environmental Assessment: Bovaird Drive (Regional Road 107) from Lake Louise

Drive/Worthington Avenue to 1.45 km west of Heritage Road, Peel Region

Date: Tuesday, May 18, 2010

Time: 6:00 p.m. to 8:00 p.m.

Location: Peel Regional Police Association, 10675 Mississauga Road, Brampton

In Attendance:

Kathy Cater	Region of Peel
	Region of Peel
Hitesh Topiwala	Region of Peel
Gayle Gorman	Region of Peel
Sean Ballaro	Region of Peel
David Sinke	AMEC Earth & Environmental
Jason Stahl	AMEC Earth & Environmental
Heather Dearlove	AMEC Earth & Environmental
Dawnett Allen	AMEC Earth & Environmental

MATTERS DISCUSSED

ACTION BY:

- 1. Public Information Centre No.1 for the above project was held on Tuesday, May 18, 2010 at the Peel Regional Police Association. Notification of the PIC was sent to stakeholders, local residents, agencies and municipal staff by mail and notices were placed in the Brampton Guardian and the Georgetown Independent on May 5 and May 14, 2010.
- 2. The PIC was hosted by representatives of Peel Region along with the consulting team from AMEC Earth & Environmental.
- 3. Display boards were prepared to summarize the following:
 - Municipal Class Environmental Assessment;
 - Existing Conditions (Transportation and Land Use);
 - Need and Justification;
 - Traffic Study Overview;
 - Environmental Inventories;
 - Planning Alternatives considered; and

MATTERS DISCUSSED ACTION B

- Next steps.
- 4. Various preliminary drawings were also prepared including an Existing Conditions drawing.
- 5. The PIC was relatively well attended by members of the public, with 17 attendees signing the register.
- 6. There has been one comment sheet submitted to date and an email from a resident requesting a link to the website to review the PIC story boards.
- 7. The PIC took an Open House format. Members of the public were invited to review the information on the Display Boards and maps and direct any queries to members of the Class EA Study Team.
- 8. Study Outlines and Comment Forms were also provided to the members of the public and they were encouraged to provide feedback on the project by submitting their comments on site, or via mail, fax or email by June 2, 2010.

Minutes prepared by:

AMEC Earth and Environmental

Per: Dawnett Allen

Environmental Planner

cc: All Present

DA

P:\Work\109089\Corr\PIC\PIC1\PICSummary-05-18-10.Doc

Region of Peel Working for you

Bovai Drive (Regional Road 107) from Lake Unise
Drive/Woungton Avenue to 1.45 km west of Here Je Road
Schedule 'C' Municipal
Class Environmental Assessment



PUBLIC COMMENT SHEET - Public Information Centre No.1 - May 18, 2010

The Region of Peel has initiated a Class Environmental Assessment to consider a wide range of options for transportation corridor improvements to satisfy future travel demands on Bovaird Drive (Regional Road 107), from Lake Louise Drive/Worthington Avenue to 1.45 km west of Heritage Road. AMEC Earth & Environmental has been retained by the Region to complete the project. This questionnaire is your opportunity to comment on this study and indicate your concerns and preferences. Your views are important to us. Please take a moment to complete this questionnaire.

Please complete the form and deposit it in the "Comment Sheet" box. Please print. Thank you.

1.	My property/interest is: (Please check all that apply) Jack/front onto Bovaird Drive within project limits
	[] general interest [] user of Bovaird Drive but not a local resident
2.	Based on the presentation of the study issues/problems we have identified, are there any other issues that we should be aware of?
	ENTRANCE INTO THE
	ASSEMBLY HALL OF JEHOVAH'S
	WITNESSES, 2594 BONAIRD OR W BRAMP ON MOUNT PLEASANT
	IF WIDENED AND CHANNELIZED
3.	Based on the evaluation of the alternative solution, do you agree with the preliminary recommended solution of: Widen Bovaird Drive to 6 lanes To FREEWAY Transit Service improvements Travel Demand Management THE RES
	Yes [/] No []
Со	mments:
_	SEC ABOVE - IF ENTRANCE CHANGED TO
	HERITAGE ROAD IVHAT
	WOULD THE REGION PRONIDE
	ON HERITAGE RDZ
_	

The information on this comment sheet is collected in accordance with the Environmental Assessment Act and will become public information. All comments will be included in the Environmental Study Report and will be made public at the conclusion of the study.

Personal information including addresses and telephone numbers will not be disclosed.

May 18, 2010

Region of Peel Working for you

Bov: Drive (Regional Road 107) from Lake uise Drive/Wornington Avenue to 1.45 km west of Heritage Road Schedule 'C' Municipal Class Environmental Assessment



4. Please include y Name:	our name and a	ddress.	+T	rivorament	Postal Code	: Lbx	199
Address:		A	081,	of 45 km	E-Mail:	SIN .	tico. C
Bandley B		(-	TRUSTER	= FOR			
Please mail or fax y Mr. Neal Smith, C.E Project Manager, T Region of Peel - Pu 9445 Airport Road, Brampton ON L6S Phone: 905-791-78 Toll free: 1-888-919 Fax: 905-791-1442 Email: neal.smith@	E.T. ransportation ublic Works Depa 3rd Floor 4J3 800 ext 7866/ 9-7800	questionn	Mr. Dav Consulta AMEC E 3215 No Burlingta Phone: Toll Free Fax: 908	rid Sinke, ant Proje Earth and orth Servion, ON I 905-335- e: 1-866- 5-335-14	P.Eng. ct Manager I Environmenta ice Road, Box 1-7R 3Y2 1-2353/ 1751-2353	Vincerest is: (Pront onto Boya)	WITNESSES)
Other Comments:	DIENSE		k you for	S CHARA	mano fina ata	e presentation antifical, are tr ware of?	in Based on the second description of the se
	PLEASE 1	LEEP	ME IN	NFORA	iev s	07AI 331	ATA TO A
	ON VHE	y K	USEC	14740	H36 75	SUP HALL	F/41 3 28/A
100			W	Er De	74 Earl	355 , 732	204 11
	1980	400	0.3	SIJBA	ND CHAM	A OSVOCI	W H
			ob solite	atoo ouds	mountly and ha	maidentous ad	Landana C.
			notulos	nended	ungger yasnin	viol the prelin	99106 DOV
			1464	Contract to Pro-			:lo
			33.	4 10-	DI BUILDING OF I	vomi souns2 tia	nstT
I The same standard		100	12:50	337	the reco	nel/i brisme() le	upo T
1	- Charles						\ \ \ \ \ \ \ \ \ \ \ \ \ \ \ \ \ \ \
		nember de proced					
							Commerts
0	I GROWN	40 0	714/7/	MB	1	3 40 91 3	36
	THIN	440	4 3	Set Are	134		
-1-0	THE PRINT	1-39	THE	03	35W		
24	77.77	7	477114	to the	A ()		
			SIMI I	1/1			

The information on this comment sheet is collected in accordance with the Environmental Assessment Act and will become public information. All comments will be included in the Environmental Study Report and will be made public at the conclusion of the study.

Personal information including addresses and telephone numbers will not be disclosed.

May 18, 2010



June 14, 2010 Project: 109089-12

Dear Sir:

RE: Transportation Corridor Improvements – Bovaird Drive (Regional Road 107) from Lake Louise Drive/Worthington Avenue to 1.45 km west of Heritage Road, City of Brampton

Thank you for completing and submitting the comment sheet provided at the Public Information Centre for the above project, held on May 18, 2010. Your comments are an important part of the Municipal Class Environmental Assessment process. Please be assured that they will be considered throughout the Class Environmental Assessment process.

In your comments you enquired about the entrance to the Assembly Hall of Jehovah's Witnesses located at 2594 Bovaird Drive West and how it might be affected if the Bovaird Drive is widened and channelized. You were also interested in learning about any plans the Region had for Heritage Road should that become the main entrance into the Hall.

In the next phase of the study, the project team will be developing and evaluating alternative designs. These designs will include details such as entrance and intersection configurations and locations. The designs, and the corresponding evaluation, will be provided for public review at the second Public Information Centre. As an interested stakeholder, you will be invited to the PIC and will be able to review and discuss the design with project team members.

As requested, you have been added to our mailing list and will be notified of our next Public Information Centre, which is anticipated to be held in Fall 2010.

Please feel free to contact us should you have any further questions.

Yours very truly,

AMEC Earth and Environmental a Division of AMEC Americas Limited,

Per: David Sinke, P. Eng.

David Sinke

DA/

P:\Work\109089\corr\PIC\PIC1\Responses\04-10-10 Pharant.doc

c.c. Neal Smith - Peel Region

109089-12



hiawatha first nation

band administration office, R.R. 2, Keene, Ontario KOL 2G0 telephone (705) 295-4421 Fax (705) 295-4424

PROEIVED

OCT 3 0 2009

FAX TRANSMISSION

To: Hitesh Topiwala Date: Oct. 29/09
Fax #: 905-791-1442 Pages: 3, including this cover sheet
From: Diane Sheridan
Subject: Bouaird Drive Improvements
COMMENTS:
Find affached information we
would like please
,
Mijgweter
on grands and a single and a single and a

IF ANY INFORMATION IS MISSING OR DOES NOT PRINT OUT CLEARLY, PLEASE CALL OUR OFFICE AND WE WILL GLADLY SEND ANOTHER COPY.



hiawatha first nation

band administration office, R.R. 2, Keene, Ontario KOL 2G0 telephone (705) 295-4421 Fax (705) 295-4424

On behalf of Hiawatha First Nation we, Diane Sheridan and Lori Ritter, would like to introduce ourselves as the consultation contacts for Hiawatha First Nation.

consult process we	require addit	s and more efficiently go thro lonal information about the	ugh the duty to
Bountd	Prive	Improvements	
- Walting			· · · · · · · · · · · · · · · · · · ·
		- max ,	project.

The information that we require is:

- 1. What stage your project is currently in?
- 2. What environmental issues have been identified?
- 3. What type or types of mitigation is proposed?
- 4. Is there an archaeological investigation or will there be one?
- 5. Will there be any treaty or inherent rights affected during the process?

We thank you in advance for your timely response to better enable us to decide whether input is required on behalf of Hiawatha First Nation.

Yours truly,

Lori Ritter & Diane Sheridan

Consultation Contacts - Hiawatha First Nation







Comment Sheet

				October 14, 2009 Our File: 109089-12
ATTENTION:	Hitesh Topiwala, Regi	on of Peel		
FAX NUMBER:	905-791-1442			
FROM:	Chief Greg Cowle		All	
Re:	Bovaird Drive Class En			ouise.
	Drive/Worthington Aver	nue to 1.45 km west	of Heritage Hoad	
We have no cond	erns and do not need to be	involved in this study	<i>Į</i> .	
We have no cond	erns at this time, but wish to	o remain on the conta	act list for this study.	
We have the follo	wing comment(s) and/or inf	ormation requiremen	igi its,:	
1	1.1 1.1 1.1	- 1	- T	
No woo	id like the	ntor mation	outlined	in _
	he allached	le Llev.	4)	id
		•		
	<u></u>			

				2
	100		78	<u> </u>
w 8	8 * 6 n		# g	. 8
su - 2000 - M.				
			# 5 E	*
		540		
				701
	A.	and	f g*	, 1
	V 2 2 2 2 2 2 2 2 2 2 2 2 2 2 2 2 2 2 2		7 2 5	
*	The state of the s			
	×		1) 5	
	8	78.		



June 30, 2010 Project: 109089-12

Dianne Sheridan Consultation Contact Hiawatha First Nation RR2 Keene. ON K0L 2G0

Dear Ms. Sheridan:

RE: Municipal Class Environmental Assessment of Bovaird Drive (Regional Road 107) from Lake Louise Drive/Worthington Avenue to 1.45 km west of Heritage Road

Thank you for your comments on the Notice of Commencement for the Bovaird Drive Municipal Class Environmental Assessment. Please be assured that your comments are important to us and will be considered throughout the Class Environmental Assessment (EA) process.

With regards to your questions, we offer the following comments:

Project Stage

We are currently in Phase 2 of the Class EA which involves identifying and evaluating alternative planning solutions to the problems on Bovaird Drive. We recently held a Public Information Centre (PIC) which consisted of an informal drop-in centre with display information on the study findings to date. These display boards are available for your review on the Region of Peel website.

Environmental Issues

The PIC display boards available on the Region's website provide a summary of the problems and opportunities identified, and an evaluation of how different planning alternatives might affect various environmental components.

Archaeological Investigation

Please find enclosed a copy of the Stage 1 Archaeological Investigation for your review.

Treaty Rights

We do not anticipate that any treaty or inherent rights will be affected.

As an interested stakeholder, you will be notified of our next Public Information Centre, which is anticipated to be held in Fall 2010.

Please feel free to contact us should you have any further questions.

Yours truly,

Neal Smith, C.E.T.

Project Manager, Transportation Program Planning

Public Works Department Regional Municipality of Peel Phone: 905-791-7800 ext. 7866

Fax: 905-791-1442

Email: neal.smith@peelregion.ca

c.c. David Sinke - AMEC Earth & Environmental

DA/



Ontario Société
Realty immobilière
Corporation de l'Ontario

1 Dundas Street West Suite 2000 Toronto, Ontario Tel: 416-327-3937

1, rue Dundas Ouest Bureau 2000 Toronto, Ontario Fax: 416-212-1131

November 2, 2009

To Hitesh Topiwala,

RE: Notice of Study Commencement: Bovaird Drive Class Environmental Assessment from Lake Louise Drive/Worthington Avenue to 1.45 km west of Heritage Road

Thank you for circulating Ontario Realty Corporation (ORC) on your Notice of Study Commencement. The ORC is the strategic manager of the government's real property with a mandate of maintaining and optimizing value of the portfolio, while ensuring real estate decisions reflect public policy objectives of the government.

Our preliminary review of your notice and supporting information indicates that ORC-managed property is not within your study area. We have no other concerns with this undertaking. Please remove ORC from your circulation list with respect to this project.

Thank you for the opportunity to provide initial comments on this undertaking. If you have any questions I can be reached at the contacts below.

Sincerely,

Lisa Myslicki

Environmental Coordinator
Ontario Realty Corporation - Professional Services
1 Dundas Street West,
Suite 2000, Toronto, Ontario
M5G 2L5
(416) 212-3768

lyslicki

lisa.myslicki@ontariorealty.ca



June 4, 2010

Jason Stahl Amec Earth & Environmental 3215 North Service Road Burlington, Ontario L7N 3G2

Re:

Bovaird Drive Class Envirionmental Assessment, Region of Peel

Rogers File: M102670

Please be advised that Rogers Communications Inc. has no plant facilities installed within the above noted study area as indicated on the enclosed mark-up plan.

If you have any questions, or require additional information, please do not hesitate to contact me at 905-897-3981.

Gary Stemerdink

Mark-up Coordinator GTAW

Hydro One Brampton Networks Inc.

175 Sandalwood Pkwy West Brampton, Ontario L7A 1E8 Tel: (905) 840-6300

www.HydroOneBrampton.com

June 21, 2010





Infrastructure Engineering AMEC Earth and Environmental 3215 North Service Road Burlington, ON L7N 3G2

Attention:

Jason Stahl, B. Eng. – E.I.T.

Re:

Email – Request to Rob Evangelista on June 5, 2010 – Bovaird Drive Utility Markup From 1.45 km west of Heritage Road to Lake Louise Drive, in the City of Brampton.

Please find enclosed, mark up of drawings red-lined for co-ordination of Hydro One Brampton existing plant in conjunction with AMEC Drawings for Bovaird Drive "Utility Markup" on the affected streets, in the City of Brampton, as described above.

The plant locations should be confirmed on site, prior to digging, by calling 905-840-6300 extension 3241 for locates. A meeting is requested to discuss any Hydro One Brampton concerns.

Please call me at (905) 840-6300 ext. 5508 to arrange a mutually suitable meeting date.

Yours truly,

Hydro One Brampton Networks Inc.

R. Evangelista, C.E.T.

Engineering Supervisor – Development Division

Enclosures – Red Lined Drawings

RE/lm



Date: May 5, 2010 Our File: 109089-14

M102670

Rogers Cable TV Limited 3573 Wolfedale Road Mississauga, ON L5C 3T6

ATTENTION: Marion Wright, OPE Coordinator

Dear Madam:

RE: Bovaird Drive Class Environmental Assessment, Region of Peel

AMEC Earth & Environmental has been retained by the Region of Peel to prepare the Class Environmental Assessment for Bovaird Drive from 1.45 km west of Heritage Road to Lake Louise Drive.

Attached is a copy of a plan drawing showing the existing road layout. The location of the existing plant and any further plans for the area are necessary to complete the study. Please mark-up the attached drawing and return or provide digital information of the plant to the undersigned.

Thank you for your attention to this matter.

Yours very truly,

AMEC EARTH & ENVIRONMENTAL a division of AMEC Americas Limited.

Per:

Jason Stahl, B.Eng., E.I.T. jason.stahl@amec.com

JS

Enclosures

c.c. Hitesh Topiwala – Region of Peel David Sinke – AMEC

P:\Work\109089\corr\Letters\Utilities\10-04-30 Rogers.doc

AMEC Earth & Environmental A division of AMEC Americas Limited 3215 North Service Road Burlington, Ontario Canada L7N 3G2 Tel (905) 335-2353 Fax (905) 335-1414



5650 Hurontario Street Mississauga, ON, Canada L5R 1C6 t 905.890.1010 1.800.668.1146 f 905.890.6747 www.peelschools.org

May 10, 2010

Mr. Neal Smith Project Manager Regional Municipality of Peel 9445 Airport Road, 3rd Floor Brampton, ON L6S 4J3 MAY 1 8 2010 FILE NO: 109089-12

Dear Mr. Smith:

RE: Class Environmental Assessment - Notice of Public Information Centre #1
Bovaird Drive West from Lake Louise Drive/Worthington Avenue to 1.45
km west of Heritage Road

Region of Peel

Thank you for your letter of May 5, 2010 informing us of the PIC #1 to be held May 18, 2010 for the above noted project. The Peel District School Board is interested in this project. Please provide us with any information that is available and keep us informed of the status of this project so that we may monitor its progress and provide comments as necessary.

If you require any further information please contact me at 905-890-1010, ext. 2217.

Yours truly,

Paul Mountford, MCIP RPP Intermediate Planning Officer

W Huntperd

Planning and Accommodation Department

S. Hare, Peel District School Board

D. Sinke, AMEC Earth and Environmental

Boyaird Heritage PIC1.doc

C.

As requested

Neal Smith, C.E.T. Project Manager, Transportation Program Planning Public Works Region of Peel 9445 Airport Road, 3rd Floor Brampton Ontario, L6S 4J3

Phone: 905-791-7800 ext 7866

Fax: 905-791-1442

Toll free 1-888-919-7800 ext 7866 Email: neal.smith@peelregion.ca Web Site www.peelregion.ca

P Please consider the environment before printing this e-mail

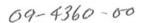
----Original Message-----

From:

Sent: May 21, 2010 1:02 PM

To: Smith, Neal Subject: Bovaird

At the PIC last Tuesday one of your designers said that they hoped to have all the data presented Tuesday on your website by the weekend. I haven't found it yet and wonder if you would fax or email me a copy of your display board 10. My fax is 905 451 7442. Thank you



Indian and Northern Affaires indiennes Affairs Canada

et du Nord Canada

www.inac.gc.ca

www.ainc.gc.ca

Your file - Votre référence 3 1 MAI 2010 Our file - Notre référence

Neal Smith Project Manager, Transportation Program Planning Public Works Department Regional Municipality of Peel 9445 Airport Rd., 3rd Floor Brampton, ON L6S 4J3



Dear Mr. Smith:

Re: Notice of Public Information Centre No.1 Bouvaird Drive Class Environmental Assessment: From Lake Louise Drive/ Worthington Avenue to 1.4 km west of Heritage Road

I am writing in response to your letter of May 5th, 2010 inquiring about any claims that may affect the subject property. I regret that we were unable to respond earlier.

We can inform you that our inventory does not include active litigation in the vicinity of this property. Please note that we are unable to make any representations regarding potential or future claims.

We cannot make any comments regarding claims filed under other departmental policies. For information on any claims you should also contact Don Boswell of the Specific Claims Branch at (819) 953-1940 to inquire about any Specific Claims. To inquire about any current Comprehensive Claims, please contact Nicole Cheechoo of Treaty and Aboriginal Government Central Operations at (819) 997-3499.

If you have any further questions please do not hesitate to contact me at (819)994-1947. Also, please note that all future requests of this nature should no longer be addressed to Marc-André Millaire. Instead, could you kindly modify your distribution list to send these requests to the following destination:

Josée Beauregard, Ontario/Nunavut Team Indian and Northern Affairs LITIGATION MANAGEMENT AND RESOLUTION BRANCH 25 Eddy Street Gatineau, Quebec K1A 0H4)

Sincerely

Josée Beauregard

Litigation Team Leader

Eastern Litigation Directorate

Litigation Management and Resolution Branch

DISCLAIMER: In this Disclaimer, "Canada" means Her Majesty the Queen in right of Canada and the Minister of Indian Affairs and Northern Development and their servants and agents. Canada does not warrant or assume any legal liability or responsibility for the accuracy, completeness, or usefulness of any data or information disclosed with this correspondence or for any actions in reliance upon such data or information or on any statement contained in this correspondence. Data and information is based on information in departmental records and is disclosed for convenience of reference only. Canada does not act as a representative for any Aboriginal group for the purpose of any claim. Information from other government sources and private sources (including Aboriginal groups) should be sought, to ensure that the information you have is accurate and complete.



Planning, Design & Development

109089-12

Date: J

June 1, 2010

To:

John Allison

From:

Susan Jorgenson, Manager, Environmental Planning

Subject: Bovaird Drive Environmental Assessment

I have reviewed the Preliminary Constraint Assessment for Terrestrial Resources, March 31, 2010 and the Preliminary Fish and Fish Habitat Assessment, March 31, 2010. I would note that both reports have:

- Used information, data and findings generated through the North West Brampton Phase 2 Urban Expansion Area Environmental Open Space Study, 2005
- Identified the need for additional field work in 2010 to supplement the preliminary reports to refine the sensitivity findings of the environmental resources along Bovaird Drive

With respect to the individual studies I would provide the following comments:

Fish Habitat Assessment:

- The Credit River Fisheries Management Plan should be as a first layer of information to define the existing fish habitat communities and management zones of the watercourses that traverse Boyaird Drive;
- CVC has been undertaking monitoring of the Credit River Tributaries (CRT) 2A, 2B, 3A and 3B as part of the efforts for the future Heritage Heights Subwatershed Study and this information should be able to qualify and/or modify the Bovaird field work and sensitivity rankings.
- C. Portt and Associates preliminary and subsequent field work in combination with the CRT monitoring information can be used to refine the CRFMP existing fish habitat community and management zone mapping.
- Table 1 should be expanded to qualify direct and indirect fish habitat; and
- I would further recommend that the table be expanded to include other criteria (e.g. linkages to other natural features) as outlined in the Interim Guidelines for the Evaluation, Classification and Management of Headwater Drainage Features, unless specifically qualified by CVC as unnecessary.

Terrestrial Resources:

- Sec. 2.1 the report should reference the following:
 - Relevant Policy could include Provincial Policy Statement 2005 under Planning Act

- Giving the timing of the EA the following direction should also be considered:
 - Region of Peel Significant Woodland and Wildlife Habitat Study, 2009 and ROPA 21A
 - Recently approved CVC Watershed Planning and Regulations Policies, 2010
- Mapping Data should confirm that the MNR's PSW mapping includes the evaluation that was undertaken as part of the North West Brampton LSA and Mount Pleasant Subwatershed Study for the Huttonville Creek and Credit River Tributaries wetlands.

• Sec. 3.1.3

- Para 2 Greenbelt Plan should acknowledge that these lands are not only within Protected Countryside but are also all identified as part of the Natural System – and briefly acknowledge that the Greenbelt has specific NHS policies and vegetative protection zones
- Para 4 this paragraph is describing terrestrial resources that fall under provincial policy, however, the final sentence appears to describe unevaluated wetlands which would fall under area municipal policies and CA regulations
- need to indicate if there are other terrestrial resources that would be considered Natural Areas and Corridors (NAC) and/or Potential NACs that fall under Brampton's OP polices (i.e. other wetlands, woodlands <30 ha [and/or 4 ha as per ROPA 21A], etc.) – acknowledge City's 10m buffer from the greater of the limit of natural hazards and/or ecological sensitivities.

• Sec. 3.1.4

- Woodlands qualify sig woodland size being examined for reader's benefits (i.e. 30 ha); however, should also consider ROPA 21A criteria for significance
- Page 7 as per the Credit Valley Secondary Plan Block Plan 1 EIR, this woodland will be removed through future development
- Wetlands should be referencing MNR's draft wetland evaluation that was prepared as part of North West Brampton LSA/MP SWS
- o Stream Crossings
 - the Fish Habitat study indicates that Tributaries 2A and 3A have permanent flowing waters and these should be considered
 - Qualify whether the stream crossing east of Mississauga being described is Huttonville Creek
- Open Fields as appear Figure 1 there appear to be several cultural meadows along the roadway, e.g. City of Brampton, Seimens Building that Tributary 3A traverses that may provide some habitat
- Valleys a description and figure indicating the extent of physical valley features is appropriate particularly for future discussion on wildlife linkages

• Sec. 4

o Reference Figure 3

o For clarification of text it would be recommend to specifically label natural features within/immediately adjacent to the study by an identifying number on Figures 1 and 2 and which can be referenced in the text

Summary:

These comments can be addressed in a revised submission that would include the results of the additional field work being undertaken in 2010.

There is an expectation either/or of these reports will include information and conclusions of both reports to provide an integrated overview of the study area.

Please let me know if you have any questions.

Thank You,

Susan Jorgenson Manager, Environmental Planning Planning & Land Development Services

Ph: 905-874-2054 Fax: 905-874-2099



109089-12

Ref. No.: 10-180

June 10, 2010

RECEIVED

JUN 15 2010

REGION OF PEEL

Mr. Neal Smith, C.E.T. Project Manager, Transportation Region of Peel – Public Works Department 9445 Airport Road, 3rd Floor Brampton ON L6S 4J3

Dear Sir:

Re:

Municipal Class Environmental Assessment of Regional Road 107 (Bovaird Drive) from Lake Louise Drive/Worthington Avenue to 1.45 km west of Heritage Road

This letter is to provide you with the Town of Halton Hills comments after the Public Information Centre held on May 18, 2010.

Staff is seeking to understand the integration of this Environmental Assessment (EA) with the Halton-Peel Boundary Area Master Plan Transportation Study. This study was recently approved by all Councils for the municipalities in the area.

As this is the first Environmental Assessment in the area since the approval of the Master Plan Study, the Town of Halton Hills is interested how the Bovaird Drive EA will address the HPBATS recommendations.

Staff would like to understand the traffic volumes entering the Hamlet of Norval from Bovaird Drive compared with the roadway capacity and what impact this may have on the operation of the signalized intersection at Winston Churchill Boulevard.

The Ministry of Transportation (MTO) is responsible for Highway 7 through Norval. Bovaird Drive ends where Highway 7 begins. Can you tell us if the MTO are participating in this EA process?

Thank you for making the Town of Halton Hills aware of this Bovaird Drive EA process and allowing us the opportunity to provide this input into the study. We would be willing to sit on an advisory committee to assist in the evaluation of impacts through the Hamlet of Norval.

Yours truly,

Chris Mills, P. Eng.

Director of Infrastructure Services & Town Engineer

TD:ac

c. MTO - Trevor Greenman
Halton Region - Maureen Van Ravens
Town of Halton Hills - Bruce MacLean



June 30, 2010 Project: 109089-12

Attention: Chris Mills, P. Eng.
Director of Infrastructure Services
Town of Halton Hills
1 Halton Hills Drive
Halton Hills (Georgetown), ON L7G 5G2

Dear Mr Mills:

RE: Municipal Class Environmental Assessment of Bovaird Drive (Regional Road 107) from Lake

Louise Drive/Worthington Avenue to 1.45 km west of Heritage Road

Thank you for your letter dated June 10th, 2010, in response to the Public Information Centre (PIC) held for this project on May 18th, 2010. Your comments are an important part of the Municipal Class Environmental Assessment. Please be assured that they will be considered throughout the Class Environmental Assessment process.

With regards to your questions, we offer the following comments:

Integration of Class EA and Halton Peel Boundary Area Transportation Study (HP-BATS)

The Bovaird Drive Class EA study is based on the results of the HP-BATS study. Therefore, the Bovaird Drive study assumes that a by-pass of Norval will be constructed at some point in the future.

Traffic Volumes

The traffic study completed for the Bovaird Drive Class EA, assuming a Norval By-pass, anticipates a reduction of traffic volumes on Bovaird Drive/Highway 7 west of the point of intersection with the Norval by-pass, following construction of the by-pass. An updated copy of the traffic study prepared for this project is attached for your reference.

MTO Participation

MTO's Engineering and Corridor Management offices were contacted in advance of the first PIC, as well as at study initiation, however, MTO staff is not actively participating in the study. We will ensure that MTO staff continue to receive notification at key points in the study.

As an interested stakeholder, you have been added to our mailing list and will be notified of our next PIC which is anticipated to be held in Fall 2010. Please feel free to contact us should you have any further questions.

Yours truly,

Neal Smith, C.E.T.

Project Manager, Transportation Program Planning

Public Works Department Regional Municipality of Peel Phone: 905-791-7800 ext. 7866

Fax: 905-791-1442

Email: neal.smith@peelregion.ca

c.c. David Sinke - AMEC Earth & Environmental

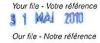
DA/

P:\Work\109089\corr\Letters\Response Letters\10-06-30 - Mills (Halton Hills).doc

et du Nord Canada

www.inac.gc.ca

www.ainc.gc.ca



Neal Smith Project Manager, Transportation Program Planning Public Works Department Regional Municipality of Peel 9445 Airport Rd., 3rd Floor Brampton, ON L6S 4J3



Dear Mr. Smith:

Re: Notice of Public Information Centre No.1 Bouvaird Drive Class **Environmental Assessment: From Lake Louise Drive/ Worthington** Avenue to 1.4 km west of Heritage Road

I am writing in response to your letter of May 5th, 2010 inquiring about any claims that may affect the subject property. I regret that we were unable to respond earlier.

We can inform you that our inventory does not include active litigation in the vicinity of this property. Please note that we are unable to make any representations regarding potential or future claims.

We cannot make any comments regarding claims filed under other departmental policies. For information on any claims you should also contact Don Boswell of the Specific Claims Branch at (819) 953-1940 to inquire about any Specific Claims. To inquire about any current Comprehensive Claims, please contact Nicole Cheechoo of Treaty and Aboriginal Government Central Operations at (819) 997-3499.



If you have any further questions please do not hesitate to contact me at (819)994-1947. Also, please note that all future requests of this nature should no longer be addressed to Marc-André Millaire. Instead, could you kindly modify your distribution list to send these requests to the following destination:

Josée Beauregard, Ontario/Nunavut Team Indian and Northern Affairs LITIGATION MANAGEMENT AND RESOLUTION BRANCH 25 Eddy Street Gatineau, Quebec K1A 0H4)

Sincerely

Josée Beauregard

Litigation Team Leader

Eastern Litigation Directorate

Litigation Management and Resolution Branch

DISCLAIMER: In this Disclaimer, "Canada" means Her Majesty the Queen in right of Canada and the Minister of Indian Affairs and Northern Development and their servants and agents. Canada does not warrant or assume any legal liability or responsibility for the accuracy, completeness, or usefulness of any data or information disclosed with this correspondence or for any actions in reliance upon such data or information or on any statement contained in this correspondence. Data and information is based on information in departmental records and is disclosed for convenience of reference only. Canada does not act as a representative for any Aboriginal group for the purpose of any claim. Information from other government sources and private sources (including Aboriginal groups) should be sought, to ensure that the information you have is accurate and complete.

From: Stahl, Jason

Sent: Thursday, June 02, 2011 2:53 PM

To: beth@greatgulfhomes.com

Cc: Stone, Danny; Sinke, David; Smith, Neal

Subject: FW: Bovaird-Winston Churchill Study Area

Hi Beth,

In response to your most recent inquiry sent May 27, 2010, we have the following response:

The current preferred alternative for Bovaird Drive consists of 6 lanes (3 in each direction) west of Mississauga Road, for approximately 500m. At this point, the lanes are reduced to provide 4 lanes (2 in each direction). As outlined in the traffic analysis report prepared by Genivar, 6 lanes are required between the North-South Transportation Corridor (NSTC) and Mississauga Road. Further, this taper point is based on the assumption that the NSTC will cross Bovaird Drive halfway between Heritage Road and Mississauga Road, parallel to the TransCanada pipeline. It should be noted, however, that the final location of the NSTC is uncertain and is subject to further study. As such, the taper point will shift to match the final location of the NSTC.

The Bovaird Drive Class EA has also considered the location of potential full movement intersections, which considers the Region of Peel Controlled Access By-Law. These locations are shown on the preferred alternative as "Potential Access Points". These access points will require additional right-of-way along Bovaird Drive to accommodate various auxiliary intersection elements (such as turning lanes, bus bays, ect.).

Due to the uncertainty of the location of the NSTC, and the potential for full access movements, the right-of-way for Bovaird Drive between Heritage Road and Mississauga Road is 50.5m. This width is based on the "Region of Peel's Minimum R.O.W. Requirement for 6 Lane Arterial Road With Single Left Turn" (see attached). The new limit is also shown as a dashed blue line on the attached plan, with the existing property line shown as a dashed red line.

With respect to the intersection with Bovaird Drive and the NSTC, we anticipate that the intersection will be a "Parclo A4" (partial cloverleaf) interchange, however, this would be subject to preliminary design. Typically, widening in addition to the road right-of-way is required approximately 250m on either side of the overpass. Again, due to the uncertainty of the final location of the NSTC, we cannot determine the full impact on the surrounding properties. As such, the final right-of-way requirements for the NSTC overpass are not shown and will be subject to further study.

Thanks for your comments in regards to the Bovaird Drive Class EA. We look forward to answering any further comments you may have.

Regards,

Jason Stahl, B.Eng., E.I.T. Designer AMEC

Burlington/Highway Engineering 3215 North Service Road, Burlington Ontario, L7N 3G2 Tel (905) 335-2353 x 1287 jason.stahl@amec.com

From: Smith, Neal [mailto:Neal.Smith@peelregion.ca]

Sent: Monday, May 30, 2011 9:13 AM

To: Sinke, David

Cc: 'beth@greatgulfhomes.com'

Subject: FW: Bovaird-Winston Churchill Study Area.

Good morning David

Can you please respond to Beth's questions?

Thank you.

Neal Smith, C.E.T.

Project Manager, Transportation Program Planning **Public Works** Region of Peel 9445 Airport Road, 3rd Floor Brampton Ontario, L6S 4J3

Phone: 905-791-7800 ext 7866

Fax: 905-791-1442

Toll free 1-888-919-7800 ext 7866 Email: neal.smith@peelregion.ca Web Site www.peelregion.ca



Please consider the environment before printing this e-mail

From: Beth Halpenny [mailto:beth@greatgulfhomes.com]

Sent: May 27, 2011 3:40 PM

To: Smith, Neal

Subject: RE: Bovaird-Winston Churchill Study Area.

I guess the key would be what does the preliminary design show in terms of right of way width and future takings. And how you have will have treated the intersection with the future north south transportation corridor as I understand it to be a full overpass.

Anything on this would be helpful

Thanks

В

From: Smith, Neal [mailto:Neal.Smith@peelregion.ca]

Sent: Friday, May 27, 2011 2:33 PM To: 'beth@greatgulfhomes.com'

Cc: Sinke, David

Subject: RE: Bovaird-Winston Churchill Study Area.

Hi Beth, it's nice to hear from you. Thank you for the updated information.

We are in the process of off finishing up the preliminary design and preparing for PIC# 2 which was scheduled for late June 2011, but may get pushed to September if we can not get the final studies completed. That's the quick update version, if you need something more detailed, please let me know. I have cc'd David Sinke; he is the project manger from AMEC.

Thank you.

Neal Smith, C.E.T.

Project Manager, Transportation Program Planning **Public Works** Region of Peel 9445 Airport Road, 3rd Floor Brampton Ontario, L6S 4J3

Phone: 905-791-7800 ext 7866

Fax: 905-791-1442

Toll free 1-888-919-7800 ext 7866 Email: neal.smith@peelregion.ca Web Site www.peelregion.ca



Please consider the environment before printing this e-mail

From: Beth Halpenny [mailto:beth@greatgulfhomes.com]

Sent: May 27, 2011 2:27 PM

To: Smith, Neal

Subject: RE: Bovaird-Winston Churchill Study Area.

Hi Neal. It is surprising that the mail was not forwarded but it was many years ago that we moved. If you able to provide me with a quick update of where you are in the EA process that would be greatly appreciated.

Thanks Beth

from: Smith, Neal [mailto:Neal.Smith@peelregion.ca]

Sent: Friday, May 27, 2011 12:58 PM

To: Warren, Andrea

Cc: 'beth@greatgulfhomes.com'

Subject: RE: Bovaird-Winston Chirchill Study Area.

Thank you.

Neal Smith, C.E.T.

Project Manager, Transportation Program Planning **Public Works** Region of Peel 9445 Airport Road, 3rd Floor Brampton Ontario, L6S 4J3

Phone: 905-791-7800 ext 7866

Fax: 905-791-1442

Toll free 1-888-919-7800 ext 7866 Email: neal.smith@peelregion.ca Web Site www.peelregion.ca



Please consider the environment before printing this e-mail

From: Warren, Andrea **Sent:** May 27, 2011 11:59 AM

To: Smith, Neal

Cc: 'beth@greatgulfhomes.com'

Subject: RE: Bovaird-Winston Chirchill Study Area.

Hi Neal, I just spoke with Beth. She has advised that all future correspondence on this file (for the Amber Forest property) should be sent to:

Great Gulf Homes 3751 Victoria Park Avenue Toronto, Ontario, M1W 3Z4

Attention: Kathleen Schofield & Beth Halpenny

I trust this is of assistance.

Thanks, **Andrea**

Andrea Warren, MCIP, RPP, PMP

MANAGER | DEVELOPMENT SERVICES PUBLIC WORKS | REGION OF PEEL

T: 905-791-7800 ext: 4355 | F: 905-791-7920 | E: andrea.warren@peelregion.ca HTTP://www.peelregion.ca | 10 Peel Centre Drive, Suite A, Brampton, ON L6T 4B9

Please consider the environment before printing this message